Opportunistic sensing in hydrology: microwave links from cellular communication networks, crowdsourced hobby meteorological stations, cell phones

Remko UijlenhoetHiddeAartManuel TommyLotteHydrology and Quantitative Water Management Group





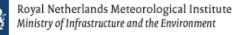


Dedicated vs. opportunistic sensors



(Victoria Roberts, 2000)







Rainfall measurements in The Netherlands

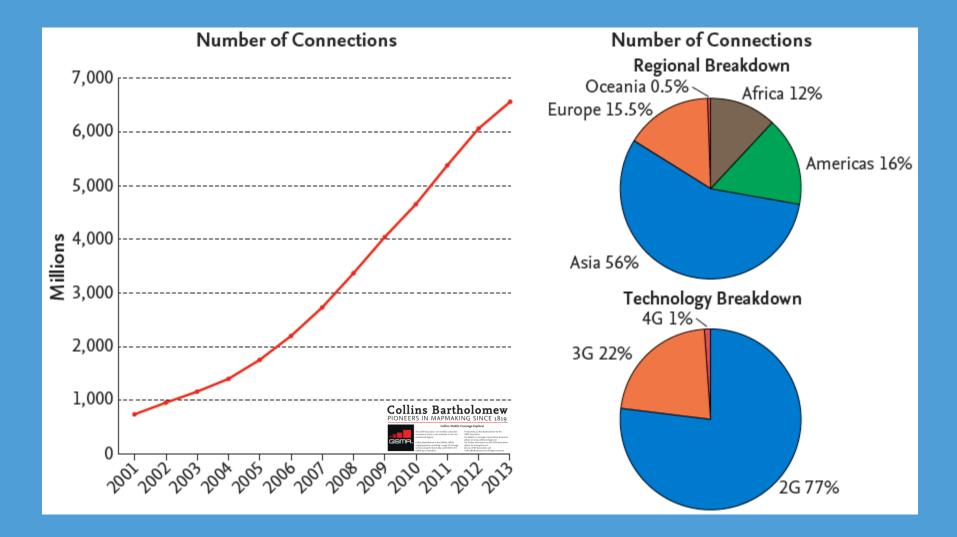






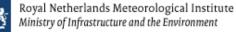


Rapid growth cellular telecommunication













WAGENINGEN UNIVERSITY WAGENINGEN UR






What are opportunistic sensors?



(Victoria Roberts, 2000)








Sensible heat flux causes fluctuations in refractive index of air (scintillations)

(Source: Wetenschap in Beeld)










Scintillometer in Benin







Optical extinction caused by rainfall

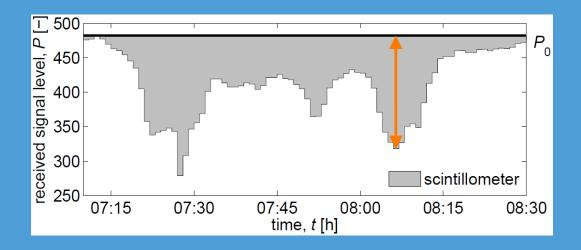








From optical extinction to rain rate



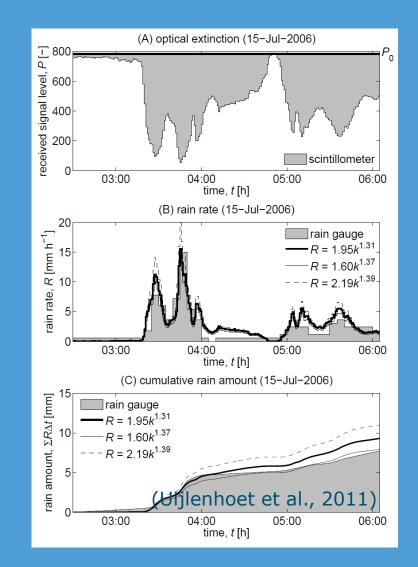
$$P(L) = P_0(L) \exp\left(-\frac{\ln 10}{10} \int_0^L k(s) ds\right)$$
$$\langle k \rangle = \frac{10}{L} \log\left(\frac{P_0(L)}{P(L)}\right)$$
$$\langle R \rangle = (\langle k \rangle / c)^{1/d}$$







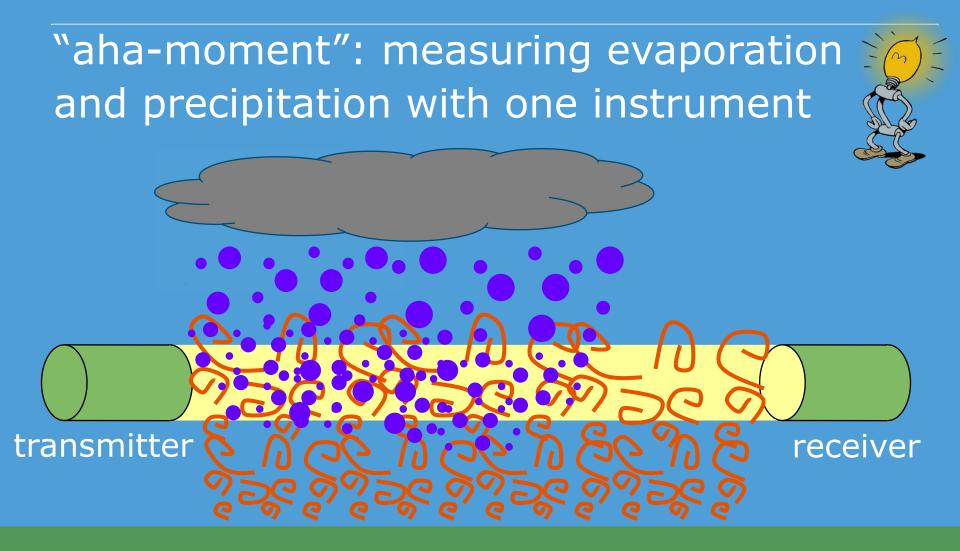
Proof of concept





WAGENINGEN UNIVERSITY WAGENINGEN UR





land surface








Rainfall monitoring using microwave links



(Victoria Roberts, 2000)

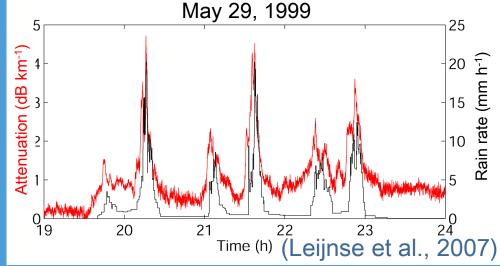


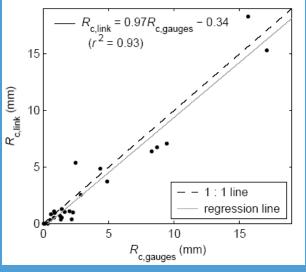




Research link Wageningen, 1999

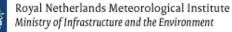




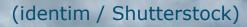








"aha-moment": there are (commercial) microwave links (nearly) everywhere

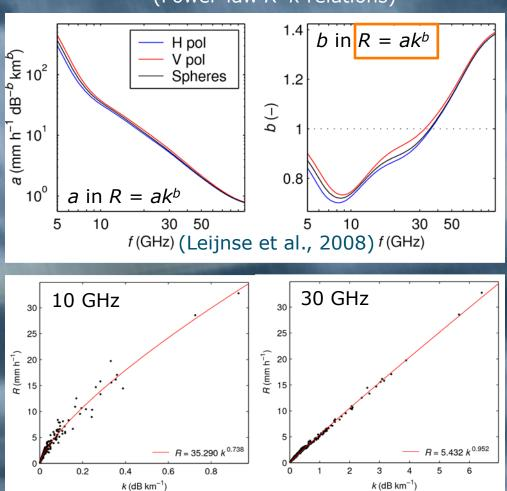




WAGENINGEN UNIVERSITY Wageningen Ur







(Power-law R-k relations)

(identim / Shutterstock)





Royal Netherlands Meteorological Institute Ministry of Infrastructure and the Environment

NUR

1960s and 70s

Rainfall attenuates radio wave communication signals at millimeter wavelengths

COWEETA RAINFALL DATA COLLECTED BY UNIV. ILLINOIS RAINDROP CAMERA AT MOONEY GAP. COOP. STUDY DATA USED ON PE H-5

ion for the Advancement of Science

Millimeter-Wave Communication through the Atmosphere

The known and unknown features in propagation of short radio waves are discussed.

D. C. Hogg

coherent radio sources with significant meter-wave band. Steadily, over the amounts of millimeter-wave power for past two decades, invention and immany years, these wavelengths have not provement have given us equipment

In spite of the fact that we have had components for utilization of the milli-

Reprinted from SCIENCE

January 5, 1968, Vol. 159, No. 3810, pages 39-46

atmosphere. My present intent, then, is to reexamine the problems of transmission through the atmosphere. Much is known, but we do not vet know, or do not know surely, some things necessary for the engineering design of reliable, useful millimeter-wave systems.

Absorption by the Clear Atmosphere

Transmission of waves along the earth's surface through a clear atmosphere is subject to attenuation due to absorption by oxygen and water vapor. This attenuation is ordinarily plotted in decibels per kilometer, as shown in Fig. 1. The theoretical curve (2) agrees satisfactorily with the measured data (3), provided suitable values are taken for the pressure broadening constants -namely, the frequency widths-of the oxygen and water-vapor lines (4).

Olsen et al., 12978, NS ON ANTENNAS AND PROPAGATION, VOL. A2-26, NO. 2, MARCH 1978

The efficiency measurements [1, table II] gave $H_0 = 1.74 \text{ mm}$ for the total gravitational deformations. The total should not be smaller than its astigmatic part; but both agree if we allow a 15-percent error for the efficiency value. The large value of (16) means that the astigmatic deformation is by far the largest part of the total deformation, and that deformations of higher order can be neglected in the design of a deformable subreflector.

ACKNOWLEDGMENT

It is a pleasure to thank R. Fisher for the elongated feed horn and for his assistance during the observations.

REFERENCES

- [1] S. von Hoerner and W. Y. Wong, "Gravitational deformation and astigmatism of tiltable radio telescopes," IEEE Trans. Antennas Propagat., vol. AP-23, pp. 689-695, 1975.
- S. von Hoerner, "The design of correcting secondary reflectors." [2] IEEE Trans. Antennas Propagator., vol. AP-24, pp. 336-340. 1976.
- [3], "Design and improvement of tiltable radio telescopes," in Vistas in Astronomy, to be published,
- [4] G. Feix, "Focus broadening by astigmatism of large microwave paraboloid antennas," Appl. Opt., vol. 8, pp. 1631-1634, 1969. J. R. Cogdell and J. H. Davis, "Astigmatism in reflector antennas," [5]
- IEEE Trans. Antennas Propagat., vol. AP-21, pp. 565-567, 1973. [6]
- J. Ruze, "Axial astigmatic fields in the focal region," IEEE Trans. Antennas Propagat., vol. AP-23, pp. 734-735, 1975.

The aR^b Relation in the Calculation of Rain Attenuation

RODERIC L. OLSEN, MEMBER, IEEE, DAVID V. ROGERS, MEMBER, IEEE, AND DANIEL B. HODGE, SENIOR MEMBER, IEEE

Abstract-Because of its simplicity, the empirical relation $A = aR^{b}$ between the specific attenuation A and the rainrate R is often used in . the calculation of rain attenuation statistics. Values for the frequencydependent parameters a and b are available, however, for only a limited number of frequencies. Some of these values, furthermore, were obtained experimentally, and may contain errors due to limitations in the experimental techniques employed. The aRb relation is shown to be

theoretical method employing a uniformly random distribution of raindrops modelled as water spheres or more complex shapes, and 2) an empirical procedure based on the approximate relation between A and the rainrate R,

(1)

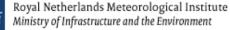
 $A = aR^b$



(Hogg, 1968)

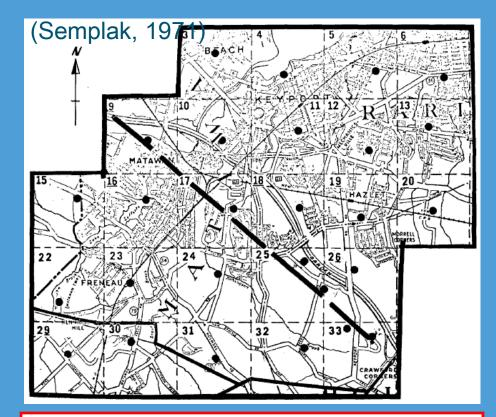
WAGENINGEN UNIVERSITY WAGENINGEN UR





Holmdel, New Jersey, US (Bell Labs)

- High-resolution rain gauge network (96 gauges over 130 km² area; mean intergauge distance 1.3 km; time resolution 10 s)
- 18.5 GHz microwave link of ~5 km length



ACKNOWLEDGMENT

The suggestion of D. C. Hogg that people additional to wave propagationists may be interested in these data is appreciated.





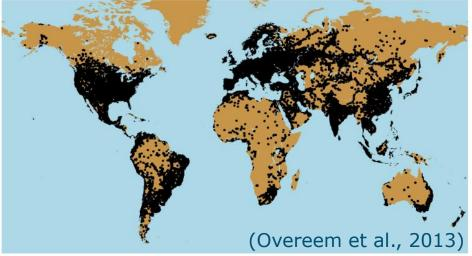


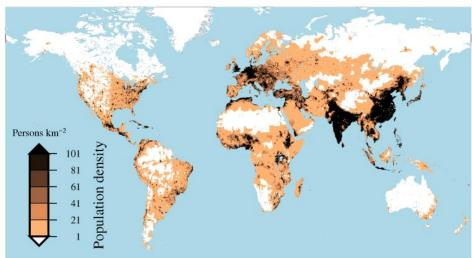
Microwave links from cell. comm. networks

Potential over poorly gauged regions / continents
Urban areas poorly gauged, but high cell phone density



(identim / Shutterstock)

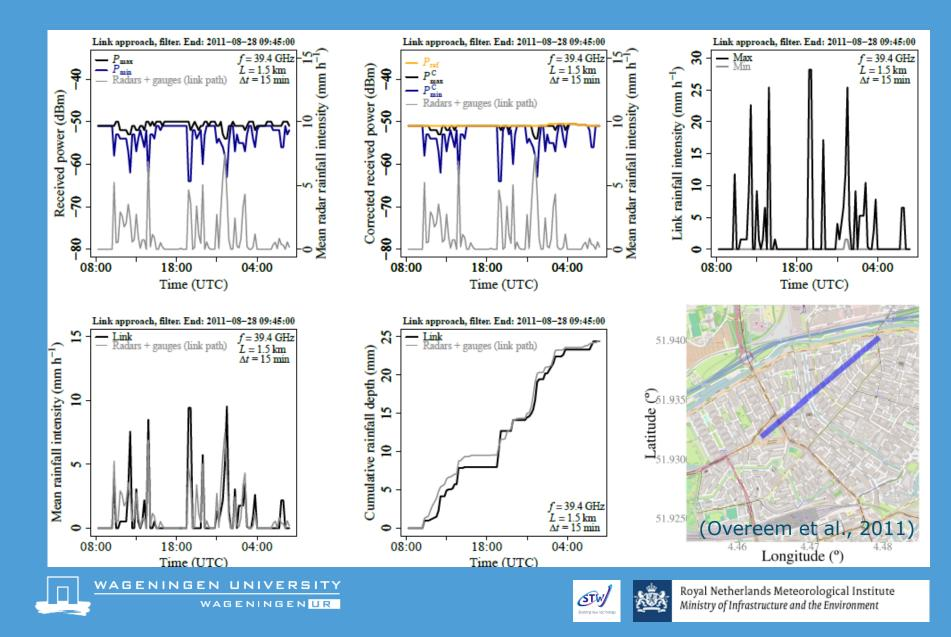




WAGENINGEN UNIVERSITY WAGENINGEN UR



Rainfall retrieval in Rotterdam

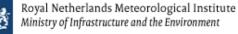


Many more microwave links than gauges

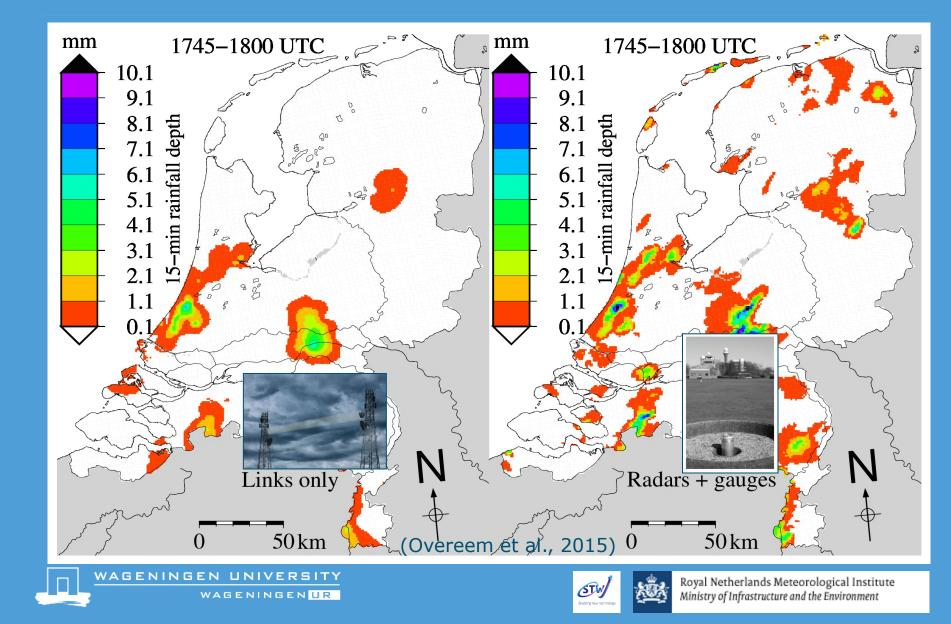




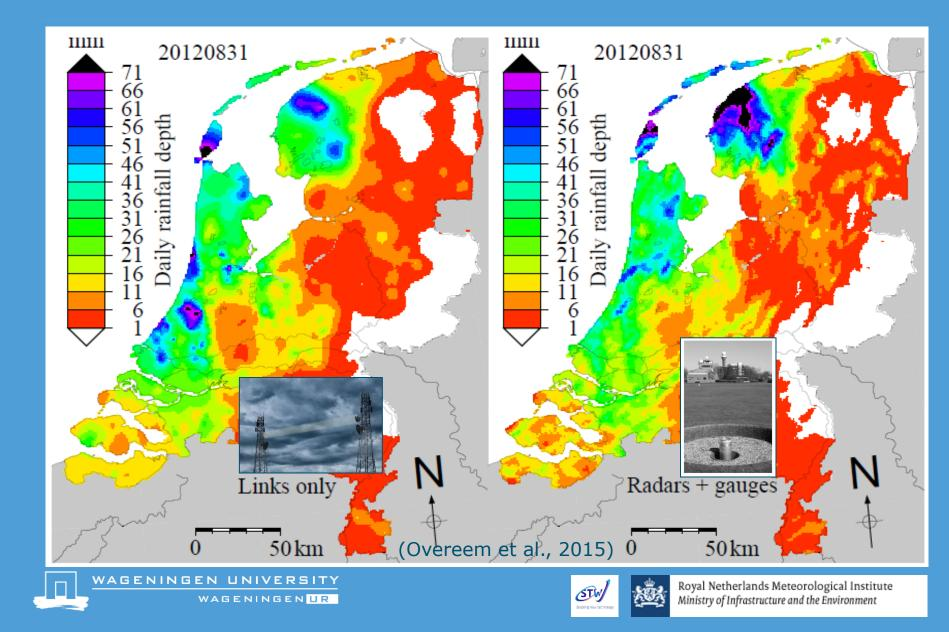




Microwave links versus radar + gauges



Microwave links versus radar + gauges

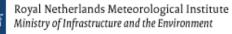


Crowdsourcing urban rainfall from personal weather stations



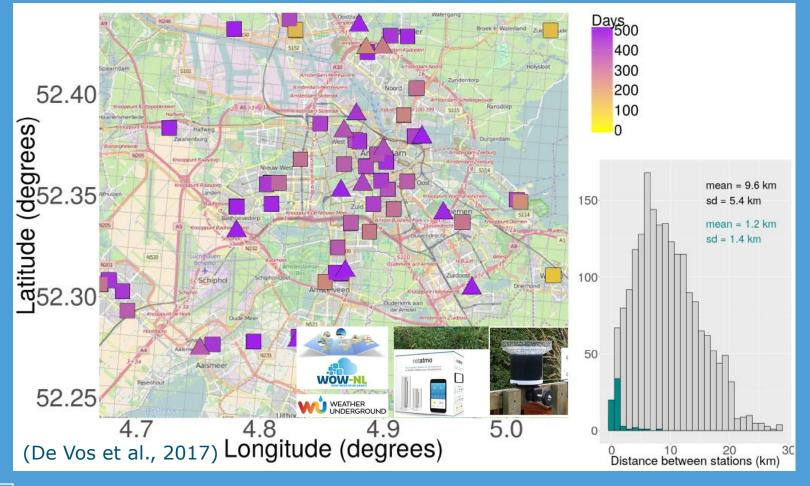
(Victoria Roberts, 2000)







"aha-moment": more personal weather stations than official rain gauges



WAGENINGEN UNIVERSITY WAGENINGEN UR



Netatmo tipping bucket rain gauge

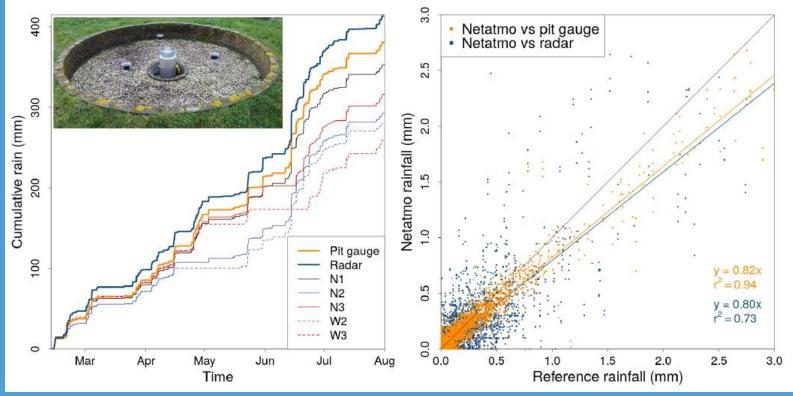


WAGENINGEN UNIVERSITY WAGENINGEN UR





Validation of Netatmo stations at Cabauw



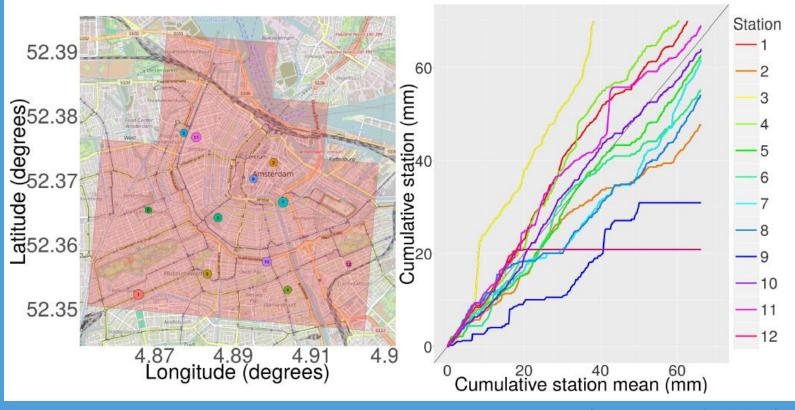
(De Vos et al., 2017)







Analysis for Amsterdam city center



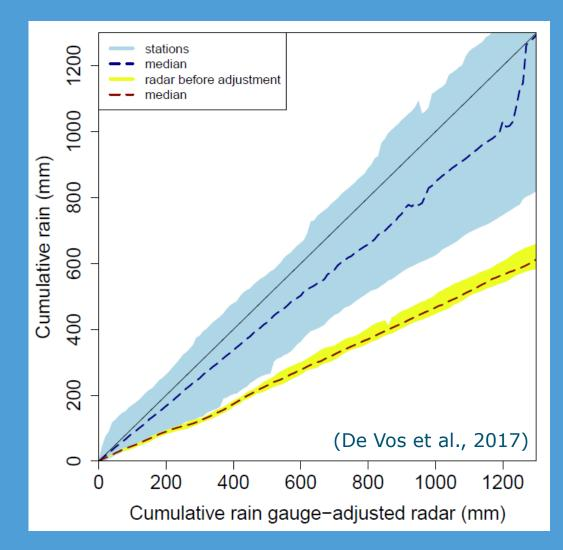
(De Vos et al., 2017)







Double mass plots (PWS versus radar)





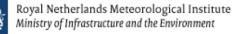


Crowdsourcing air temperatures from cell phones



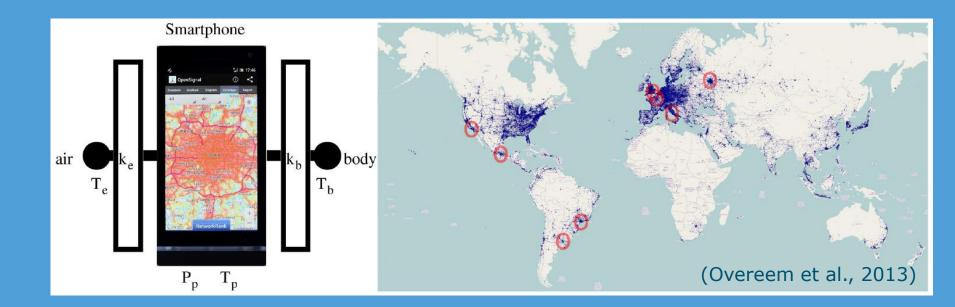
(Victoria Roberts, 2000)





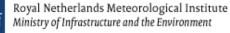


"aha-moment": smartphones can be used as (urban) thermometers

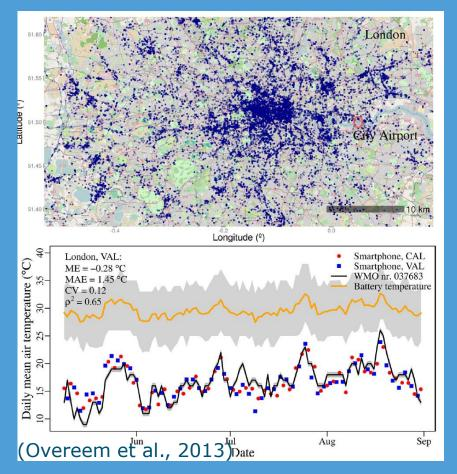






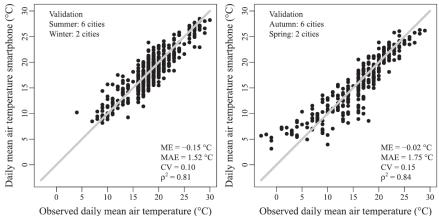


Daily mean urban air temperatures from smartphone battery temperatures



$$P_{\rm p} = P_{\rm e} + P_{\rm b} = k_{\rm e}(T_{\rm p} - T_{\rm e}) + k_{\rm b}(T_{\rm p} - T_{\rm b})$$

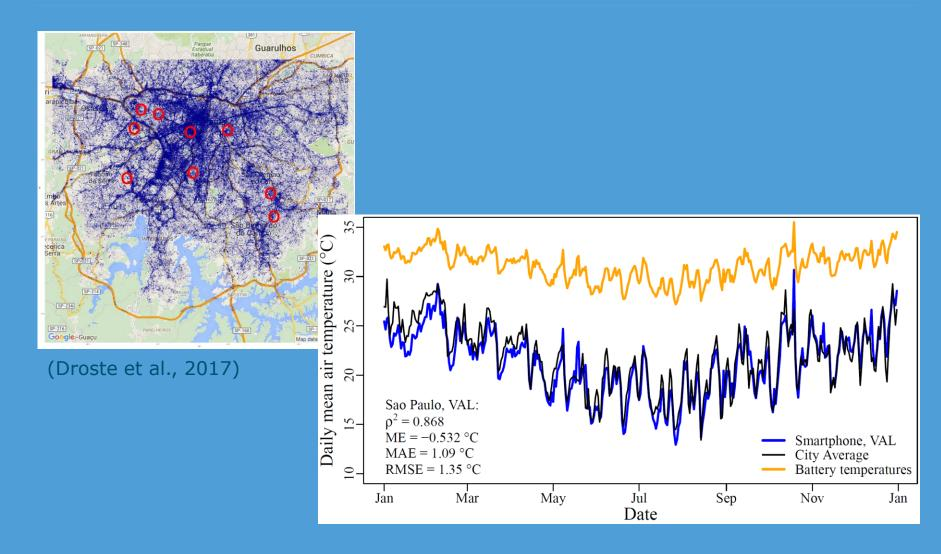
$$T_{\rm e} = \left(1 + \frac{k_{\rm b}}{k_{\rm e}}\right)T_{\rm p} - \left(\frac{k_{\rm b}}{k_{\rm e}}T_{\rm b} + \frac{P_{\rm p}}{k_{\rm e}}\right)$$







Improved resolution for São Paulo







Remko.Uijlenhoet @wur.nl







